LOT ACREAGE				
LOT #		S.F.		
1	BLOCK 1	7425		
2	BLOCK 1	5750		
3	BLOCK 1	5750		
4	BLOCK 1	5750		
5	BLOCK 1	5750		
6	BLOCK 1	5750		
7	BLOCK 1	5750		
8	BLOCK 1	5750		
9	BLOCK 1	5750		
10	BLOCK 1	5750		
11	BLOCK 1	5750		
12	BLOCK 1	5750		

13 BLOCK 1 6689

LO	T ACRE	ΞΑ	GE	LC	LOT ACREAGE				LOT ACREAGE				
LOT #	BLOCK	<	S.F.	LOT #	BLOCK	S.F.		LOT #	BLOCK		S.F.		
1	BLOCK	3	6965	18	BLOCK 3	8386		35	BLOCK	3	6201		
2	BLOCK	3	5980	19	BLOCK 3	7362		36	BLOCK	3	6201		
3	BLOCK	3	5980	20	BLOCK 3	6201		37	BLOCK	3	6062		
4	BLOCK	3	5980	21	BLOCK 3	6201		38	BLOCK	3	7787		
5	BLOCK	3	5980	22	BLOCK 3	6201		39	BLOCK	3	13235		
6	BLOCK	3	5980	23	BLOCK 3	6201		40	BLOCK	3	6882		
7	BLOCK	3	5963	24	BLOCK 3	6201		41	BLOCK	3	5735		
8	BLOCK	3	10335	25	BLOCK 3	6201		42	BLOCK	3	5750		
9	BLOCK	3	10251	26	BLOCK 3	6201		43	BLOCK	3	5750		
10	BLOCK	3	9936	27	BLOCK 3	6201		44	BLOCK	3	5750		
11	BLOCK	3	8336	28	BLOCK 3	6201		45	BLOCK	3	5750		
12	BLOCK	3	10257	29	BLOCK 3	6201		46	BLOCK	3	5750		
13	BLOCK	3	12177	30	BLOCK 3	6201		47	BLOCK	3	5750		
14	BLOCK	3	7817	31	BLOCK 3	6201		48	BLOCK	3	5750		
15	BLOCK	3	7286	32	BLOCK 3	6201		49	BLOCK	3	5750		
16	BLOCK	3	8022	33	BLOCK 3	6201		50	BLOCK	3	5750		

17 BLOCK 3 9660 34 BLOCK 3 6201 51 BLOCK 3 6275

L(LOT ACREAGE								
LOT #	BLOCK	S.F.							
1	BLOCK 4	6275							
2	BLOCK 4	5750							
3	BLOCK 4	5751							
4	BLOCK 4	6918							
5	BLOCK 4	7693							
6	BLOCK 4	8670							
7	BLOCK 4	7020							
8	BLOCK 4	6120							
9	BLOCK 4	6120							
10	BLOCK 4	6120							
11	BLOCK 4	6120							

	-01 /(01(2/	.02	`	, , , , , , , , , , , , , , , , , , ,		_		, , , , , , , , ,	-, , ,	
LOT	# BLOCK	S.F.	LOT #	BLOCK		S.F.	LOT #	BLOCK	,	S
1	BLOCK 5	6444	18	BLOCK 5	,	5923	1	BLOCK	6	63
2	BLOCK 5	5750	19	BLOCK 5	,	6275	2	BLOCK	6	57
3	BLOCK 5	5750	20	BLOCK 5	,	6448	3	BLOCK	6	57
4	BLOCK 5	5750	21	BLOCK 5	,	5980	4	BLOCK	6	57
5	BLOCK 5	5750	22	BLOCK 5	,	5980	5	BLOCK	6	57
6	BLOCK 5	6300	23	BLOCK 5	,	5980	6	BLOCK	6	62
7	BLOCK 5	11552	24	BLOCK 5	,	5980	7	BLOCK	6	99
8	BLOCK 5	7401	25	BLOCK 5	,	5980	8	BLOCK	6	72
9	BLOCK 5	6792	26	BLOCK 5	,	5980	9	BLOCK	6	66
10	BLOCK 5	5980	27	BLOCK 5	,	5980	10	BLOCK	0	61
11	BLOCK 5	5980	28	BLOCK 5	,	5980	11	BLOCK	6	58
12	BLOCK 5	5980	29	BLOCK 5	,	5980	12	BLOCK	6	58
13	BLOCK 5	5980	30	BLOCK 5)	5980	13	BLOCK	6	5
14	BLOCK 5	5980	31	BLOCK 5)	5980				
15	BLOCK 5	5980	32	BLOCK 5)	6022				
16	BLOCK 5	5980	33	BLOCK 5		6492				
17	BLOCK 5	5980	34	BLOCK 5	,	11407				

LOT ACREAGE | LOT ACREAGE

LOT ACREAGE			LOT ACREAGE				LOT ACREAGE		
LOT #	BLOCK	S.F.	LOT #	BLOCK	S.F.		LOT #	BLOCK	S.F.
1	BLOCK 6	6359	14	BLOCK 6	5865		1	BLOCK 7	7889
2	BLOCK 6	5750	15	BLOCK 6	6907		2	BLOCK 7	7947
3	BLOCK 6	5750	16	BLOCK 6	6332		3	BLOCK 7	8083
4	BLOCK 6	5750	17	BLOCK 6	5980		4	BLOCK 7	6341
5	BLOCK 6	5750	18	BLOCK 6	5980		5	BLOCK 7	6325
6	BLOCK 6	6287	19	BLOCK 6	5980		6	BLOCK 7	6325
7	BLOCK 6	9911	20	BLOCK 6	5980		7	BLOCK 7	6850
8	BLOCK 6	7261	21	BLOCK 6	5980		8	BLOCK 7	6907
9	BLOCK 6	6658	22	BLOCK 6	5980		9	BLOCK 7	5923
10	BLOCK 6	6133	23	BLOCK 6	6000		10	BLOCK 7	5923
11	BLOCK 6	5865	24	BLOCK 6	6397		11	BLOCK 7	5922
12	BLOCK 6	5865	25	BLOCK 6	6936		12	BLOCK 7	5922
13	BLOCK 6	5865	26	BLOCK 6	10331		13	BLOCK 7	6427
						-	14	BLOCK 7	8154
							15	BLOCK 7	6932
							16	BLOCK 7	6530

LC	LOT ACREAGE										
LOT #	BLOCK	S.F.									
1	BLOCK 8	9319									
2	BLOCK 8	6855									
3	BLOCK 8	6009									
4	BLOCK 8	5991									
5	BLOCK 8	7404									

20 | BLOCK 9 | 6360 | 21 BLOCK 9 8017

LOT ACREAGE

.OT #| BLOCK | S.F

BLOCK 12 8362

2 BLOCK 12 7003

3 BLOCK 12 6401

4 BLOCK 12 6000

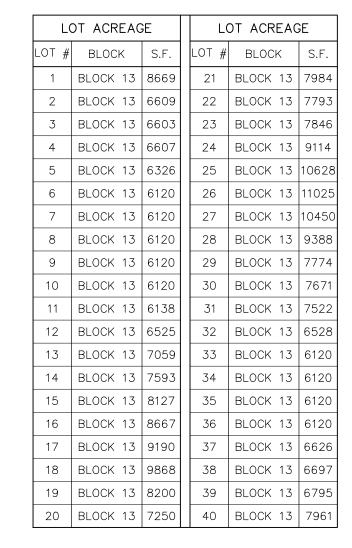
5 BLOCK 12 6000

6 BLOCK 12 6000

7 | BLOCK 12 | 6119 |

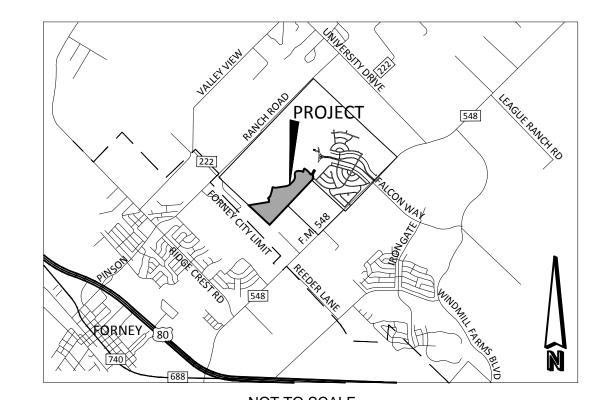
LOT ACREAGE				L	OT ACRE	EAG	ΞE	L	OT ACR	ΕA
LOT #	BLOCK	S.F.		LOT #	BLOCK	<	S.F.	LOT #	BLOC	<
1	BLOCK 9	8120		1	BLOCK	10	7810	19	BLOCK	10
2	BLOCK 9	6365		2	BLOCK	10	6446	20	BLOCK	10
3	BLOCK 9	6365		3	BLOCK	10	6391	21	BLOCK	10
4	BLOCK 9	6348		4	BLOCK	10	6424	22	BLOCK	10
5	BLOCK 9	6382		5	BLOCK	10	6335	23	BLOCK	10
6	BLOCK 9	6327		6	BLOCK	10	6000	24	BLOCK	10
7	BLOCK 9	6060		7	BLOCK	10	6000	25	BLOCK	10
8	BLOCK 9	6060		8	BLOCK	10	6000	26	BLOCK	10
9	BLOCK 9	6060		9	BLOCK	10	6000	27	BLOCK	10
10	BLOCK 9	6060		10	BLOCK	10	6000	28	BLOCK	10
11	BLOCK 9	6060		11	BLOCK	10	6000	29	BLOCK	10
12	BLOCK 9	6060		12	BLOCK	10	6000	30	BLOCK	10
13	BLOCK 9	6060		13	BLOCK	10	6000	31	BLOCK	10
14	BLOCK 9	6060		14	BLOCK	10	6000	32	BLOCK	10
15	BLOCK 9	6060		15	BLOCK	10	6000	33	BLOCK	10
16	BLOCK 9	6060		16	BLOCK	10	6000	34	BLOCK	10
17	BLOCK 9	6060		17	BLOCK	10	6164	35	BLOCK	10
18	BLOCK 9	6107		18	BLOCK	10	6401	36	BLOCK	10
19	BLOCK 9	6360	'							

	_			
		LC	OT ACREA	GE
S.F.		LOT #	BLOCK	S.F.
7351		1	BLOCK 11	7976
257		2	BLOCK 11	6860
399		3	BLOCK 11	6187
120		4	BLOCK 11	6000
120		5	BLOCK 11	6000
120		6	BLOCK 11	6000
120		7	BLOCK 11	6000
120		8	BLOCK 11	6000
120		9	BLOCK 11	6000
120		10	BLOCK 11	6000
120		11	BLOCK 11	6000
120		12	BLOCK 11	6000
6116		13	BLOCK 11	6000
240		14	BLOCK 11	6000
463		15	BLOCK 11	8189
369		_		
407				
7816				



L(OT ACREAC	E	LOT ACREAGE					
LOT #	BLOCK	S.F.	LOT # BLOCK S.F.					
1	BLOCK 14	7113	19 BLOCK 14 6000					
2	BLOCK 14	6432	20 BLOCK 14 6000					
3	BLOCK 14	6297	21 BLOCK 14 6000					
4	BLOCK 14	6297	22 BLOCK 14 6439					
5	BLOCK 14	6329	23 BLOCK 14 6820					
6	BLOCK 14	6398	24 BLOCK 14 9266					
7	BLOCK 14	6087	25 BLOCK 14 7680					
8	BLOCK 14	6000	26 BLOCK 14 6226					
9	BLOCK 14	6000	27 BLOCK 14 6000					
10	BLOCK 14	6000	28 BLOCK 14 6000					
11	BLOCK 14	6000	29 BLOCK 14 7868					
12	BLOCK 14	6000	30 BLOCK 14 9402					
13	BLOCK 14	6000	31 BLOCK 14 6500					
14	BLOCK 14	6000	32 BLOCK 14 6500					
15	BLOCK 14	6000	33 BLOCK 14 6488					
16	BLOCK 14	6000	34 BLOCK 14 6335					
17	BLOCK 14	6000	35 BLOCK 14 6095					
18	BLOCK 14	6000						

		LOT A		
		NAME	BLOCK	S.F.
COMMON	AREA	Α	BLOCK 4	67856
COMMON	AREA	В	BLOCK 3	33483
COMMON	AREA	С	BLOCK 3	78150
COMMON	AREA	D	BLOCK 8	29219
COMMON	AREA	E	BLOCK 2	44094
COMMON	AREA	F	BLOCK 3	153075
COMMON	AREA	G	ROUNDABOUT	3848
COMMON	AREA	Н	BLOCK 9	74726
COMMON	AREA	Ì	BLOCK 14	100111
COMMON	AREA	J	ROUNDABOUT	3848
COMMON	AREA	K	BLOCK 13	13556
COMMON	AREA	L	BLOCK 12	4940
COMMON	AREA	М	BLOCK 14	4977



NOT TO SCALE

PURPOSE OF PLAT THE PURPOSE OF THIS PLAT IS TO CREATE 337 RESIDENTIAL LOTS AND 13 COMMON AREAS FROM A 86.231 ACRE TRACT OF LAND CONVEYED TO WS-DDV DEVELOPMENT, LLC

LEGEND Drainage Easement

U.E. Utility Easement Drainage/Utility Easement P.U.D.E. Pedestrian, Drainage & Util. Esmt. Building Line C1 Curve No.

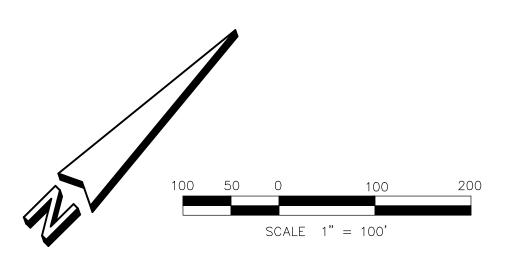
> Line No. 1/2" Iron rod set with a yellow plastic cap stamped "JVC" (unless otherwise noted)

Control Monument

Point of Curvature or Tangency on

M.R.K.C.T. = Map Records of Kaufman County, Texas D.R.K.C.T. = Deed Records of Kaufman County, Texas O.P.R.K.C.T. = Official Public Records of Kaufman County, Texas

NO STRUCTURES EXIST WITHIN THE SITE BOUNDARY



PRELIMINARY PLAT DEVONSHIRE VILLAGE 3A, VILLAGE 3B VILLAGE 4A & VILLAGE 4B

LOTS 1-13, BLOCK 1; LOTS 1-11, BLOCK 2 LOTS 1-51, BLOCK 3, LOTS 1-11, BLOCK 4 LOTS 1-34, BLOCK 5, LOTS 1-26, BLOCK 6 LOTS 1-16, BLOCK 7, LOTS 1-5, BLOCK 8 LOTS 1-21, BLOCK 9, LOTS 1-36, BLOCK 10 LOTS 1-15, BLOCK 11, LOTS 1-23, BLOCK 12 LOTS 1-40, BLOCK 13, LOTS 1-35, BLOCK 14 **COMMON AREAS A-M** OUT OF THE

JUAN LOPEZ SURVEY, ABSTRACT No. 286 86.231 ACRES / 337 LOTS & 13 COMMON AREAS CITY OF DALLAS ETJ

KAUFMAN COUNTY, TEXAS FILE NO. S145-021R

> 18 August 2015 SHEET 2 OF 3

Engineer/Surveyor:
J. Volk Consulting, Inc. 830 Central Parkway East, Suite 300 Plano, Texas 75074 972-201-3100

Owner/Applicant: WS - DDV Development, LLC 660 Steamboat Road 3rd floor Greenwich, CT 06830 203-413-7345



